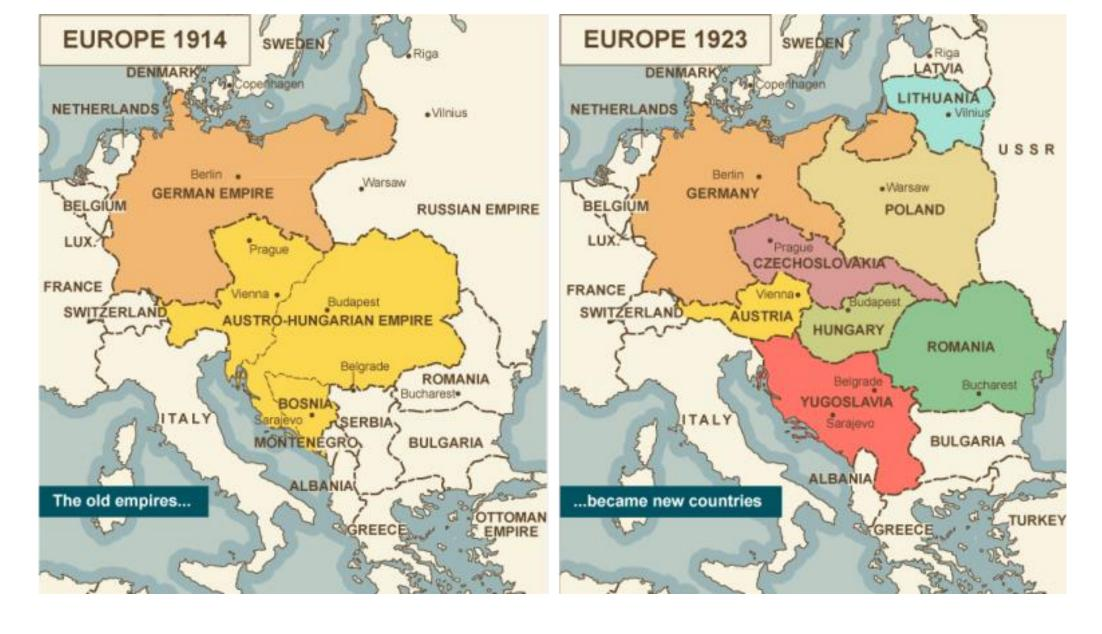
Association for Borderlands Studies World Conference 11 July, 2018, Fertőrákos





1984: Rock Over Borders



1918: Fall of empires – new "one-nation-states", new borders

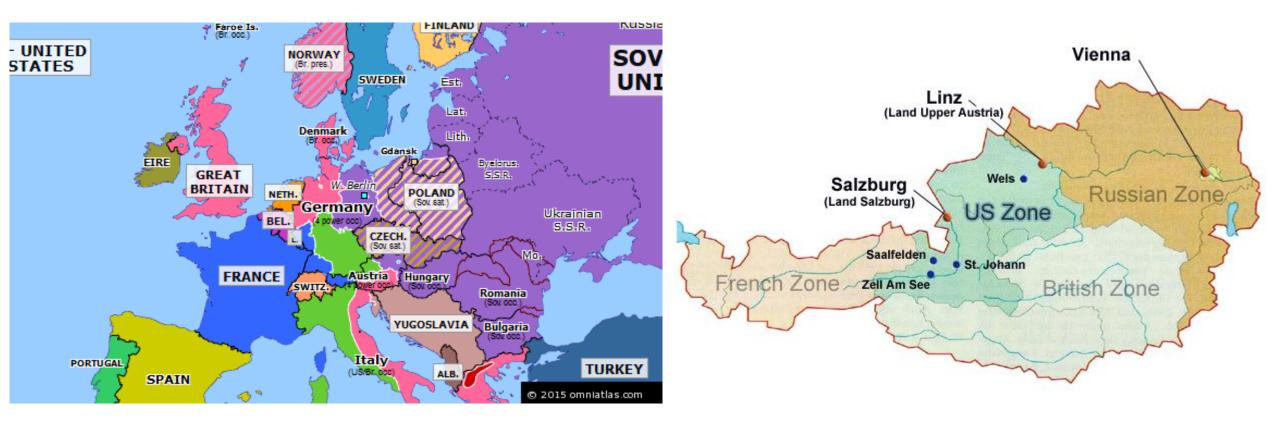


1920: Peace treaty in Trianon for Hungary (5 successor states)

Consequenses: application for passport and visa

rigid border control, border guards are parts of the armies local border traffic

border area = borderland + border district




1945-1948: Occupation zones in Europe and new border changes Allied occupation in Austria (Russian zone) West from Hungary Old and new political ideologies: nationalism and communism Restoration of the former borders in Hungary Reconstruction of the border guard under Communist control





The Iron Curtain (Churchill, 1946) in 1949 and 1955 2 blocks: democracy vs dictatorship Isolation, fear, militarization and cold war





1949-1955: main direction in border protection in Hungary: South war histeria towards Yugoslavia (enemy of the Soviet Union) espionage, distrust, relocation from border area power concentration

fortresses, 600 km barbed wire fences, 2 Millions land mines, Hungarian Border Guard is part of the State Defense Authorities (infamous ÁVH) militarization (machine guns, mortars)


Collapse of local border traffic, economic connections, social connections, infrastructure towards every neighbour country

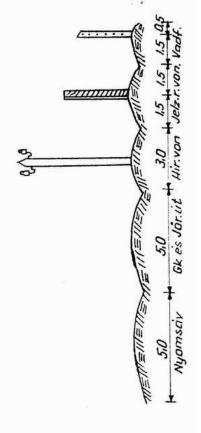


1953-1956: little detente in border control
Mine clearing in the Southern borderland
1956: anti-stalinist revolution in Hungary
and Soviet invasion – fall of the control
Open borders 1 November 1956 -1 March 1957
Ca. 200 000 Hungarian citizens emmigrated




Sz-100. jelzőkerités





Rajka Hansåg-vill.telep Döridomb Miklósmajor Tőzeggyár



1956-1965-. Restoration of the Iron Curtain
– and the rigid border defense
The main direction: West - towards Republic of Austria
350 km expensive and barbed wire fence





1965-1970: Building of an electric indicating system on the Western border – frontier of the Warsaw Pact countries
33 villages stuck between the system and the border line

Many false alerts: 3000-4000 per year, 2/3 part because of wild animals







1965: introduction of 2 passport: red passport for the socialist countries and blue passport for the "capitalist" countries (+Yugoslavia) 1970 and 1974 passport system reforms ("little liberties")



Control on the Czechoslovak-Hungarian border 1960:







20 August 1968: Invansion of the troops of Warsaw Pact in Czechoslovakia against political reforms
The Hungarian People's Army convoy on border area



1975: Helsinki Accords (Brezniev in centre and Tito in right) E.g. Respect for human rights and fundamental freedoms, including the freedom of thought, conscience, religion or belief Co-operation among States etc.



K.u.K: Bruno Kreisky chancellor of Austria and János Kádár general secretary – special Austrian-Hungarian in foreign politics and border connections





Spring and summer in 1988: Romanian border guards and Hungarian refugees With Hungarian border guards at the time of systematisation in Romania





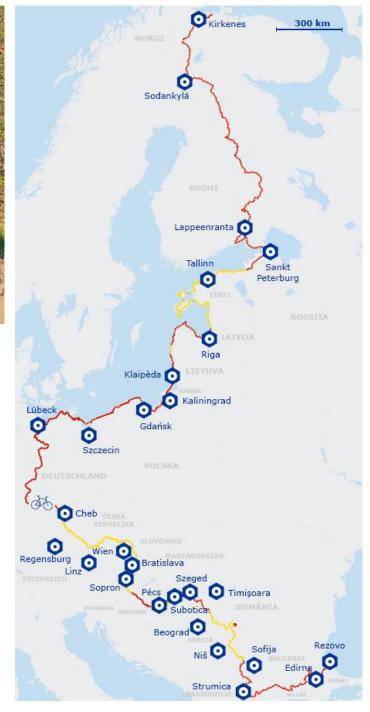
1 January 1988: Introduction of "world passport" in Hungary 1988: 62 million passport control and 12 million car control (!)





27 February 1989. Communist party's political committee decision 2 May 1989: Start of the release of technical indicator system on the Western borde and Károly Grósz communist general secretary with border guard officers





Thank You for Your Attention

